LAKE BANK RESTORATION EXHIBIT

FOR

WILDBLUE

FORT MYERS, LEE COUNTY, FLORIDA

ALICO ROA 00

INDEX OF DRAWINGS

SHEET DESCRIPTION 1.0 COVER SHEET AND LOCATION MAP

- 2.0 MASTER LAKE BANK RESTORATION
- 3.0-3.13 DETAILED LAKE BANK RESTORATIO 4.0 TYPICAL LAKE SECTIONS



SITE ADDRESS

13500 ALICO ROAD FT. MYERS, FLORIDA 33913

PROJECT DATUM STATE PLANE FLORIDA WEST ZONE NAD 1983 (NSRS2007) NORTH AMERICAN VERTICAL DATUM (NAVD) 1988


NOTE: CONTRACTOR MUST OBTAIN AND KEEP ON FILE A COPY OF ALL PERMITS REQUIRED PRIOR TO COMMENCEMENT OF ANY CONSTRUCTION ACTIVITY

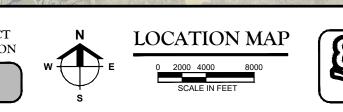
DESIGN TEAM

PROJECT ENGINEER	PROJECT MANAGEMENT
CARL BARRACO, P.E.	DOUG TARN
DESIGN ENGINEER	PROJECT SURVEYOR
-	-
LEAD DESIGN TECHNICIAN	SITE PLANNING
CHRISTOPHER PAULY	-
DESIGN STAFF	LAND PLANNING
-	-
QUALITY CONTROL	RECORD DRAWINGS
DOUG TARN	-

THESE PLANS MAY HAVE BEEN MODIFIED IN SIZE BY REPRODUCTION. THIS MUST BE CONSIDERED WHEN OBTAINING SCALED DATA.

ALL DIMENSIONS ARE IN FEET.







ENGINEER OF RECORDS SIGNATURE AND SEAL APPLY TO THE FOLLOWING PLAN SHEETS, EXCLUDING ANY SUPPLEMENTS

P
" N PLAN AND KEY SHEET
ION PLAN

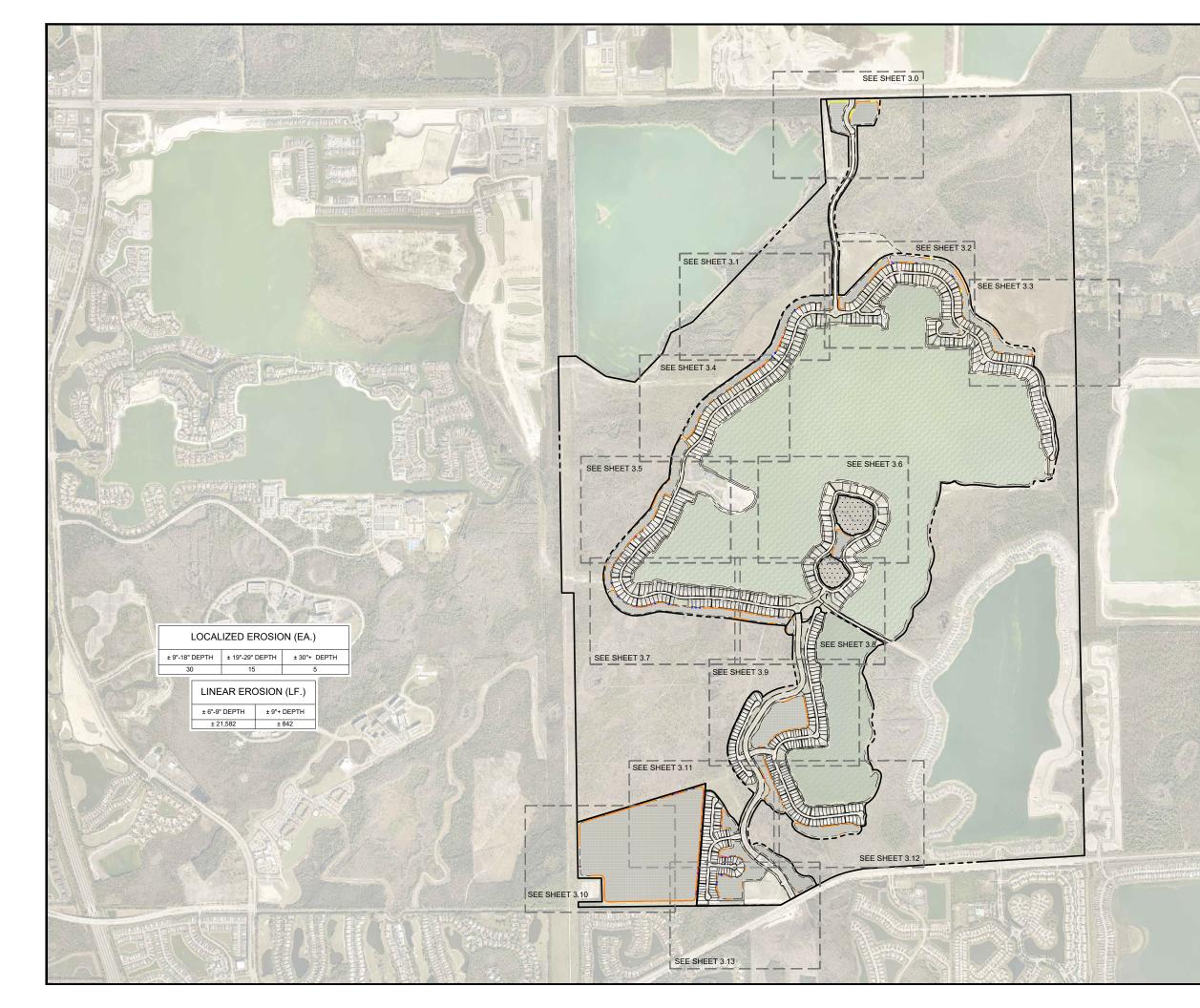
- XREF DRAWING NAME 23620LBR01.DWG -23620LBR12.DWG 23620LBR15.DWG -
- 23620LBR18.DWG -

BID EXHIBIT 03/23/2023

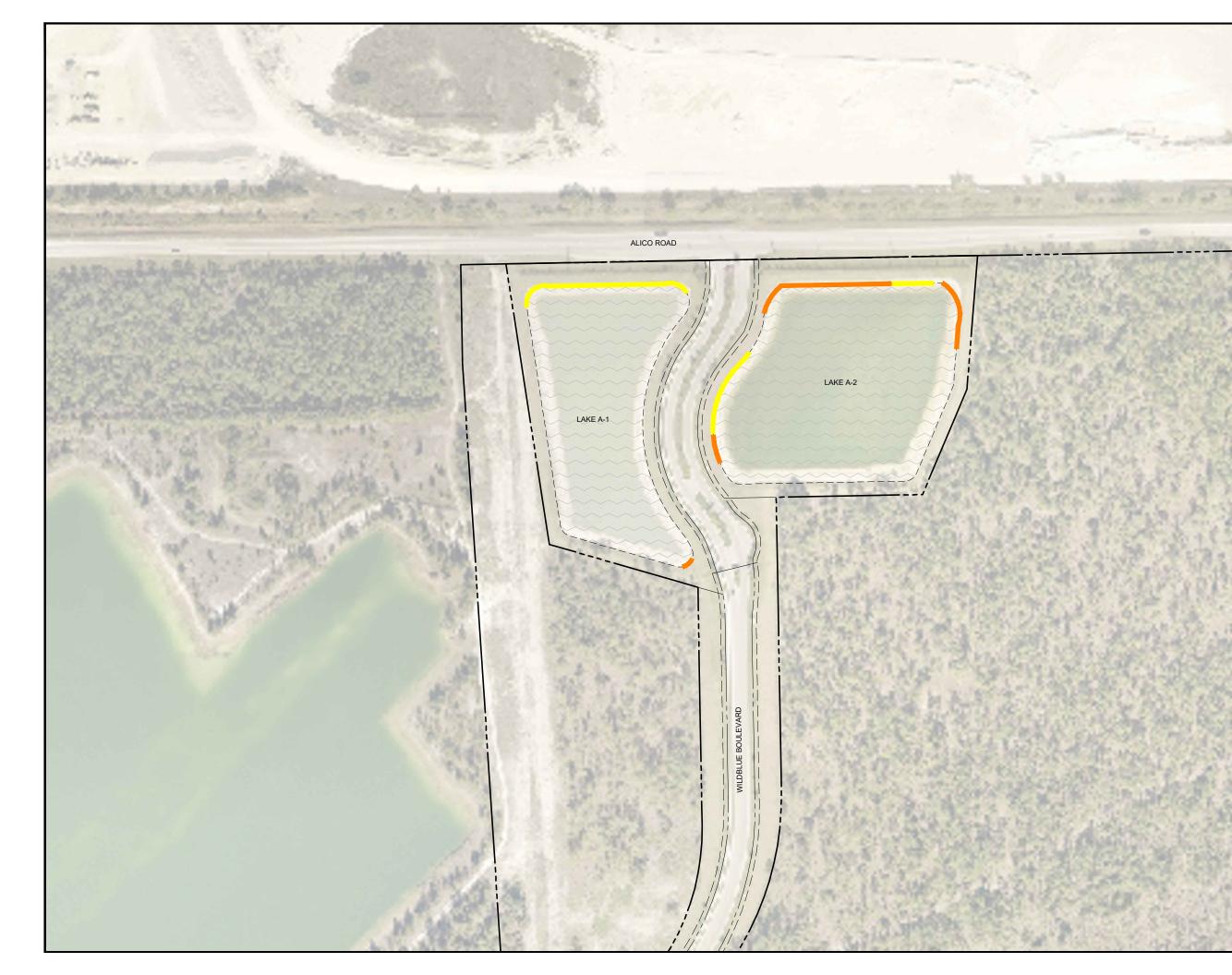
PLAN STATUS

		and As	ssociates, Inc.
	CIVIL ENG		- LAND SURVEYING
		_	ANNING
			raco.net
			BLVD., SUITE 100 DRAWER 2800
	FORT	MYERS, FLO	ORIDA 33902-2800 9) 461-3170
			461-3169
			S OF AUTHORIZATION
	ENGINEE		SURVEYING LB-6940
		PREPAR	RED FOR
	**	m n	
	N N	/ILD	BLUE
	C	ОММ	UNITY
	DF	VFLC	DPMENT
		DIST	RICI
	1	PROJECT D	ESCRIPTION
	N N	/ILD	BLUE
		CI	DD
		U	JD
	L	EE COUNT	Y, FLORIDA
	T I 110 F		
			RELIMINARY AND R CONCEPTUAL
			RPOSES ONLY.
	SITE	LAYOUT	AND LAND USE
	INTEN	SITIES OR	DENSITIES MAY
			ICANTLY BASED
			ITAL AND / OR CONSTRAINTS
			PORTUNITIES.
	DRAWING NOT		T SEAL, SIGNATURE AND DATE
	C COPYRIGH	T 2023, BARR	ACO AND ASSOCIATES, INC. ASSIGNMENTS ARE PROHIBITED
		23620LBR01.D	
		J:\23620\DWG	
		THU. 3-23-202	
	PLOT BY	CHRIS PAULY	
	CR	OSS REFERE	NCED DRAWINGS
	MASTER = B	AI-COVER-1.D	WG
		PLAN RE	VISIONS
			74710
		PLAN S	STATUS
		BID EX 03/23	KHIBIT /2023
		03/23	12023
	0		SHEET
	1		
	PROJECT	/ FILE NO.	SHEET NUMBER
	236	620	1.0
_	200		1.0

Rarraco



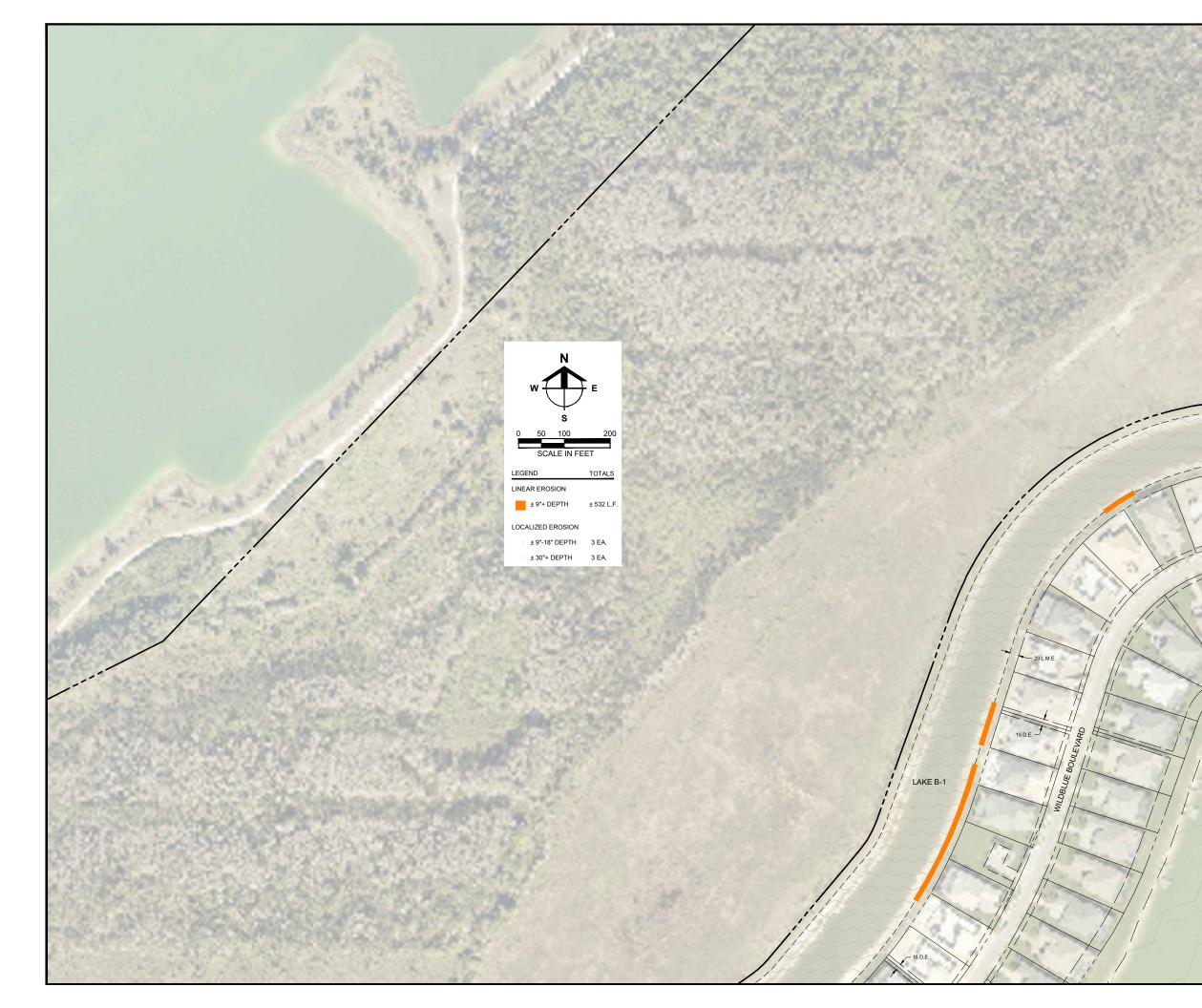
N N SCALE IN FEET LIGEND: LINEAR EROSION	CIVIL ENGINEERING LAND PL WWW.bal 2271 McGREGOR POST OFFICE FORT MYERS, FLC PHONE (23 FAX (239) FLORIDA CERTIFICATE ENGINEERING 7995	TTACO.NET BLVD., SUITE 100 DRAWER 2800 DRIDA 33902-2800 9) 461-3169 S OF AUTHORIZATION
LINEAR EROSION ± 6°-9° DEPTH ± 9°+ DEPTH LOCALIZED EROSION 0 ± 9°-18° DEPTH 0 ± 19°-29° DEPTH 0 ± 30°+ DEPTH	COMM DEVELC DIST	DPMENT RICT
	PROJECT DI	SCRIPTION
	WILD CI	BLUE DD
	LEE COUNT	Y, FLORIDA
	INTENDED FOR	RELIMINARY AND R CONCEPTUAL RPOSES ONLY.
	INTENSITIES OR CHANGE SIGNIF UPON SURVEY ENVIRONMEN REGULATORY	AND LAND USE DENSITIES MAY ICANTLY BASED ENGINEERING, ITAL AND / OR CONSTRAINTS PORTUNITIES.
par 1	COPYRIGHT 2023, BARR	I SEAL, SIGNATURE AND DATE ACO AND ASSOCIATES, INC.
and the work	FILE NAME 23620LBR12.D	ASSIGNMENTS ARE PROHIBITED
	LOCATION J:\23620\DWG	
	PLOT DATE THU. 3-23-202 PLOT BY CHRIS PAULY	3 - 3:01 PM
	CROSS REFEREN	ICED DRAWINGS
Dr.O	PLAN RE	VISIONS
Le de se		
- Harden Hall Market Street St	PLAN S BID EX 03/23	
	MASTER L	AKE BANK TION PLAN
自我。《	PROJECT / FILE NO.	SHEET NUMBER
SE DHALLE	20020	2.0



w the s	Ē
0 50 100	200
SCALE IN FE	ET
LEGEND	TOTALS
LINEAR EROSION	
± 6"-9" DEPTH	± 703 L.F.
± 9"+ DEPTH	± 582 L.F.

Australian

© copyrigid Reproduction	PLAN RE PLAN RE BID ED DETA LAKE	LBR\ 3-3:02 PM NCED DRAWINGS VISIONS VISIONS	
© COPYRIGIES	PLAN RE PLAN RE BID ED DETA LAKE	ACO AND ASSOCIATES, INC. ASSIGNMENTS ARE PROHIBITED WVG LER\ 3 - 3:02 PM VCED DRAWINGS VISIONS VISIONS	
© COPYRIGI REPRODUCTIO FILE NAME LOCATION PLOT DATE PLOT BY	PLAN RE PLAN RE PLAN SE PLAN SE	ACO AND ASSOCIATES, INC. ASSIGNMENTS ARE PROHIBITED WG LBR\ 3 - 3:02 PM VISIONS VISIONS VISIONS STATUS KHIBIT /2023 VILED	
© COPYRIGI REPRODUCTIO FILE NAME LOCATION PLOT DATE PLOT BY	PLAN RE PLAN RE PLAN SE PLAN SE	ACO AND ASSOCIATES, INC. ASSIGNMENTS ARE PROHIBITED WG LBR\ 3 - 3:02 PM VISIONS VISIONS VISIONS STATUS KHIBIT /2023 VILED	
© COPYRIGI REPRODUCTIO FILE NAME LOCATION PLOT DATE PLOT BY	PLAN RE PLAN RE PLAN RE PLAN S BID ED BID ED	ACO AND ASSOCIATES, INC. ASSIGNMENTS ARE PROHIBITED WG LER\ 3 - 3:02 PM CED DRAWINGS VISIONS	
© COPYRIGI REPRODUCTIO FILE NAME LOCATION PLOT DATE PLOT BY	PLAN RE PLAN RE PLAN RE PLAN S BID ED BID ED	ACO AND ASSOCIATES, INC. ASSIGNMENTS ARE PROHIBITED WG LER\ 3 - 3:02 PM CED DRAWINGS VISIONS	
© COPYRIGI REPRODUCTIO FILE NAME LOCATION PLOT DATE PLOT BY	PLAN RE PLAN R	ACO AND ASSOCIATES, INC. ASSIGNMENTS ARE PROHIBITED WG LBR\ 3 - 3:02 PM NCED DRAWINGS	
© COPYRIGI REPRODUCTIO FILE NAME LOCATION PLOT DATE PLOT BY	HT 2023, BARR, N, CHANGES OR J 23620LBR15.D J:1236201DWG THU. 3-23-2022 CHRIS PAULY COSS REFEREN	ACO AND ASSOCIATES, INC. ASSIGNMENTS ARE PROHIBITED WG LBR\ 3 - 3:02 PM NCED DRAWINGS	
© COPYRIGI REPRODUCTIO FILE NAME LOCATION PLOT DATE PLOT BY	HT 2023, BARR, N, CHANGES OR J 23620LBR15.D J:1236201DWG THU. 3-23-2022 CHRIS PAULY COSS REFEREN	ACO AND ASSOCIATES, INC. ASSIGNMENTS ARE PROHIBITED WG LBR\ 3 - 3:02 PM NCED DRAWINGS	
© COPYRIGI REPRODUCTIO FILE NAME LOCATION PLOT DATE PLOT BY	HT 2023, BARR, N, CHANGES OR J 23620LBR15.D J:1236201DWG THU. 3-23-2022 CHRIS PAULY COSS REFEREN	ACO AND ASSOCIATES, INC. ASSIGNMENTS ARE PROHIBITED WG LBR\ 3 - 3:02 PM NCED DRAWINGS	
© COPYRIGI REPRODUCTIO FILE NAME LOCATION PLOT DATE PLOT BY	HT 2023, BARR, N, CHANGES OR J 23620LBR15.D J:1236201DWG THU. 3-23-2022 CHRIS PAULY COSS REFEREN	ACO AND ASSOCIATES, INC. ASSIGNMENTS ARE PROHIBITED WG LBR\ 3 - 3:02 PM NCED DRAWINGS	
© COPYRIGI REPRODUCTIO FILE NAME LOCATION PLOT DATE PLOT BY	HT 2023, BARR, N, CHANGES OR J 23620LBR15.D J:1236201DWG THU. 3-23-2022 CHRIS PAULY COSS REFEREN	ACO AND ASSOCIATES, INC. ASSIGNMENTS ARE PROHIBITED WG LBR\ 3 - 3:02 PM NCED DRAWINGS	
© COPYRIGI REPRODUCTIO FILE NAME LOCATION PLOT DATE PLOT BY	HT 2023, BARR, N, CHANGES OR J 23620LBR15.D J:1236201DWG THU. 3-23-2022 CHRIS PAULY COSS REFEREN	ACO AND ASSOCIATES, INC. ASSIGNMENTS ARE PROHIBITED WG LBR\ 3 - 3:02 PM NCED DRAWINGS	
© COPYRIGI REPRODUCTIO FILE NAME LOCATION PLOT DATE PLOT BY	HT 2023, BARR, N, CHANGES OR J 23620LBR15.D J:1236201DWG THU. 3-23-2022 CHRIS PAULY COSS REFEREN	ACO AND ASSOCIATES, INC. ASSIGNMENTS ARE PROHIBITED WG LBR\ 3 - 3:02 PM NCED DRAWINGS	
© COPYRIGI REPRODUCTIO FILE NAME LOCATION PLOT DATE PLOT BY	HT 2023, BARR, IN, CHANGES OR J 23620LBR15.D J:\23620\DWG\ THU. 3-23-202: CHRIS PAULY	ACO AND ASSOCIATES, INC. ASSIGNMENTS ARE PROHIBITED WWG LLBR\ 3 - 3:02 PM	
© COPYRIGI REPRODUCTIO FILE NAME LOCATION PLOT DATE PLOT BY	HT 2023, BARR, IN, CHANGES OR J 23620LBR15.D J:\23620\DWG\ THU. 3-23-202: CHRIS PAULY	ACO AND ASSOCIATES, INC. ASSIGNMENTS ARE PROHIBITED WWG LLBR\ 3 - 3:02 PM	
© COPYRIGI REPRODUCTIO FILE NAME LOCATION PLOT DATE PLOT BY	HT 2023, BARR, IN, CHANGES OR J 23620LBR15.D J:\23620\DWG\ THU. 3-23-202: CHRIS PAULY	ACO AND ASSOCIATES, INC. ASSIGNMENTS ARE PROHIBITED WWG LLBR\ 3 - 3:02 PM	
© COPYRIGI REPRODUCTIO FILE NAME LOCATION PLOT DATE	HT 2023, BARR, N, CHANGES OR 23620LBR15.D J:\23620\DWG\ THU. 3-23-202	ACO AND ASSOCIATES, INC. ASSIGNMENTS ARE PROHIBITED WG ILBR\	
C COPYRIGI REPRODUCTIO	HT 2023, BARRA IN, CHANGES OR 23620LBR15.D	ACO AND ASSOCIATES, INC. ASSIGNMENTS ARE PROHIBITED	
COPYRIGI REPRODUCTIO	HT 2023, BARR	ACO AND ASSOCIATES, INC. ASSIGNMENTS ARE PROHIBITED	
AND / OR OPPORTUNITIES.			
ENVIRONMENTAL AND / OR REGULATORY CONSTRAINTS			
UPON	N SURVEY,	ICANTLY BASED , ENGINEERING,	
INTEN	ISITIES OR	DENSITIES MAY	
		AND LAND USE	
INTE	NDED FOF	RELIMINARY AND R CONCEPTUAL RPOSES ONLY.	
TUIO			
		Y, FLORIDA	
.			
	CL	JD	
v			
XX	лір	BLUE	
	- NUJEUT DE		
	PROJECT DE	ESCRIPTION	
	DIST		
DEVELOPMENT			
COMMUNITY			
W	ALD	BLUE	
ENGINEE	RING 7995 - PREPAR	SURVEYING LB-6940 RED FOR	
		S OF AUTHORIZATION	
FURI	PHONE (23		
FORT	2271 McGREGOR BLVD., SUITE 100 POST OFFICE DRAWER 2800		
PO	w.baı	raco.net	
2271 N PO	GINEERING LAND PL	- LAND SURVEYING ANNING	
2271 N PO	and As	ssociates, Inc.	
2271 N PO		Iau	



ESP.	\mathbf{R}		raco
42 2 C	CIVIL EN	IGINEERING	ssociates, Inc.
3.6			anning
	2271	McGREGOR	BLVD., SUITE 100
1000 100			DRAWER 2800 ORIDA 33902-2800 9) 461 3170
		FAX (239)	
		RING 7995 -	SURVEYING LB-6940
1121		PREPAR	RED FOR
6.2.2.	v	л	BLUE
			UNITY
Section 16			OPMENT
6 7 22	2.	DIST	
\$ 25 1		-	
and the			
		PROJECT D	ESCRIPTION
12572.0			
all and a			
1 million	V		BLUE
		CL	DD
		LEE COUNT	Y, FLORIDA
	тше		RELIMINARY AND
	INTE	NDED FOF	CONCEPTUAL RPOSES ONLY.
			AND LAND USE
	CHAN	IGE SIGNIF	ICANTLY BASED
	EN REG	VIRONMEN	ITAL AND / OR CONSTRAINTS
	AN	ID / OR OPI	PORTUNITIES.
0			
*	C COPYRIG	HT 2023, BARR	T SEAL, SIGNATURE AND DATE ACO AND ASSOCIATES, INC.
/	REPRODUCTIO		ASSIGNMENTS ARE PROHIBITED
1	LOCATION	J:\23620\DWG THU. 3-23-202	
//	PLOT DATE PLOT BY	CHRIS PAULY	5 J.UZ I W
	CF	ROSS REFEREN	NCED DRAWINGS
		PLAN RE	VISIONS
		PLAN S	STATUS
		BID EX 03/23	
		DETA LAKE	AILED BANK
	RES		TION PLAN
		۲/ FILE NO.	SHEET NUMBER
	23	620	3.1



\mathbf{N}	CIVIL ENGINEERII LAND 2271 McGREGG POST OFFIC FORT MYERS, PHONE (FAX (2) FLORIDA CERTIFICA ENGINEERING 799	Associates, Inc. NG-LAND SURVEYING PLANNING ATTACO.NET TATACO.NET EDRAWER 200 FLORIDA 33902-2800 239) 461-3170 91 461-3179 SURVEYING LB-6940 5- SURVEYING LB-6940 ARED FOR
LINEAR EROSION ± 6"-9" DEPTH ± 139 L.F. ± 9"+ DEPTH ± 2,160 L.F. LOCALIZED EROSION • ± 9"-18" DEPTH 4 EA. • ± 19"-29" DEPTH 1 EA.	COMN DEVEL DIS	DBLUE MUNITY OPMENT IRICT
	PROJECT	DESCRIPTION
		DBLUE DD
	LEE COU	NTY, FLORIDA
	INTENDED F PLANNING F SITE LAYOU INTENSITIES (CHANGE SIGN UPON SURVE ENVIRONM REGULATOF	PRELIMINARY AND OR CONCEPTUAL 'URPOSES ONLY. T AND LAND USE OR DENSITIES MAY HIFICANTLY BASED EY, ENGINEERING, ENTAL AND / OR Y CONSTRAINTS OPPORTUNITIES.
	© COPYRIGHT 2023, BA REPRODUCTION, CHANGES FILE NAME 23620LBR1 LOCATION J:236201DV PLOT DATE THU: 3-23-2 PLOT BY CHRIS PAL	VG\LBR\ 2023 - 3:03 PM
	PLAN	REVISIONS
		N STATUS
		EXHIBIT 23/2023
	LAKI	AILED E BANK ATION PLAN
	23620	3.2



P arraco
and Associates, Inc.
CIVIL ENGINEERING - LAND SURVEYING LAND PLANNING
www.barraco.net
2271 McGREGOR BLVD., SUITE 100 POST OFFICE DRAWER 2800 FORT MYERS, FLORIDA 33902-2800 PHONE (239) 461-3170 FAX (239) 461-3169
FLORIDA CERTIFICATES OF AUTHORIZATION ENGINEERING 7995 - SURVEYING LB-6940
PREDARED FOR

WILDBLUE COMMUNITY DEVELOPMENT DISTRICT

PROJECT DESCRIPTION

Sec.

100 100

-

100

WILDBLUE CDD

LEE COUNTY, FLORIDA

THIS PLAN IS PRELIMINARY AND INTENDED FOR CONCEPTUAL PLANNING PURPOSES ONLY.

SITE LAYOUT AND LAND USE INTENSITIES OR DENSITIES MAY CHANGE SIGNIFICANTLY BASED UPON SURVEY, ENGINEERING, ENVIRONMENTAL AND / OR REGULATORY CONSTRAINTS AND / OR OPPORTUNITIES.

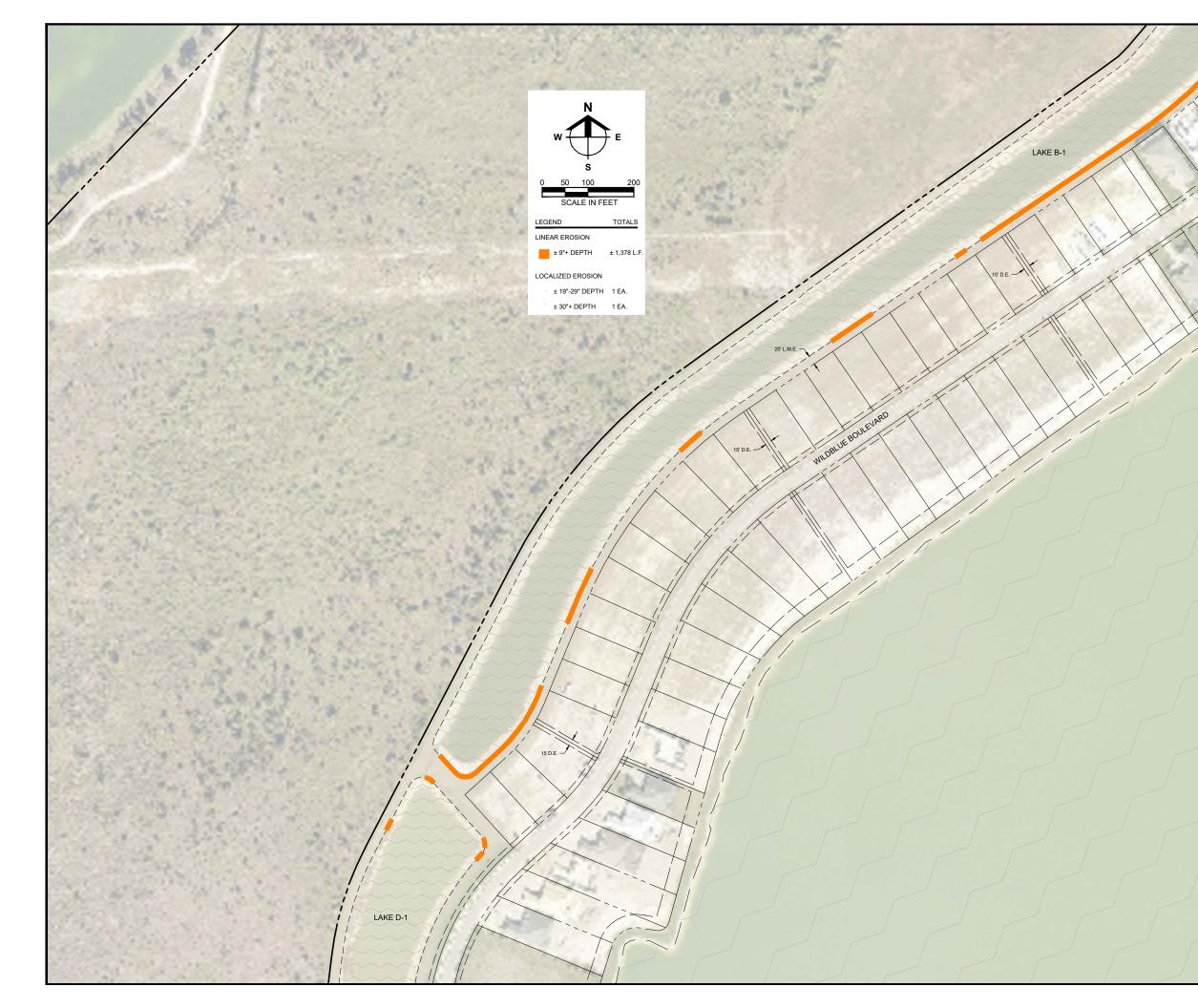
RAWING NOT VALID WITHOUT SEAL, SIGNATURE AND DAT OCOPYRIGHT 2023, BARRACO AND ASSOCIATES, IN PRODUCTION, CHANGES OR ASSIGNMENTS ARE PROHIBITE

CROSS REFERENCED DRAWINGS	
PLOT BY	CHRIS PAULY
PLOT DATE	THU. 3-23-2023 - 3:03 PM
LOCATION	J:\23620\DWG\LBR\
FILE NAME	23620LBR15.DWG

PLAN REVISIONS
PLAN STATUS
BID EXHIBIT 03/23/2023

DETAILED LAKE BANK **RESTORATION PLAN**

SHEET NUMBER PROJECT / FILE NO. 23620





15' D E

WILDBLUE COMMUNITY DEVELOPMENT DISTRICT

PROJECT DESCRIPTION

WILDBLUE CDD

LEE COUNTY, FLORIDA

THIS PLAN IS PRELIMINARY AND INTENDED FOR CONCEPTUAL PLANNING PURPOSES ONLY.

SITE LAYOUT AND LAND USE INTENSITIES OR DENSITIES MAY CHANGE SIGNIFICANTLY BASED UPON SURVEY, ENGINEERING, ENVIRONMENTAL AND / OR REGULATORY CONSTRAINTS AND / OR OPPORTUNITIES.

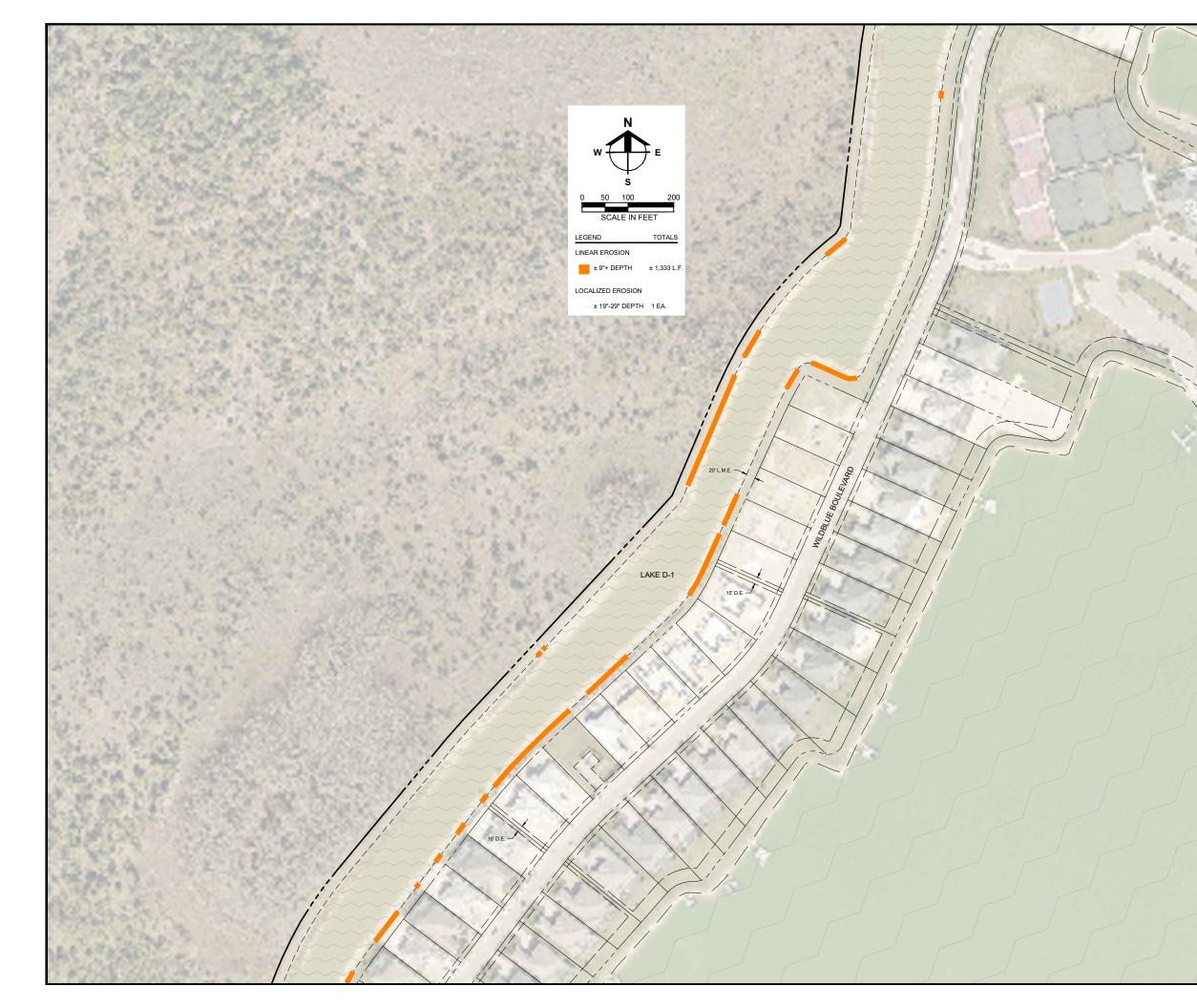
AWING NOT VALID WITHOUT SEAL, SIGNATURE AND DAT COPYRIGHT 2023, BARRACO AND ASSOCIATES, IN PRODUCTION, CHANGES OR ASSIGNMENTS ARE PROHIBITE

FILE NAME	23620LBR15.DWG
LOCATION	J:\23620\DWG\LBR\
PLOT DATE	THU. 3-23-2023 - 3:04 PM
PLOT BY	CHRIS PAULY

CROSS REFERENCED DRAWINGS

PLAN REVISIONS
PLAN STATUS
 BID EXHIBIT 03/23/2023
DETAILED LAKE BANK

RESTORATION PLAN PROJECT / FILE NO. SHEET NUMBER 3.4



P arraco
and Associates, Inc.
CIVIL ENGINEERING - LAND SURVEYING LAND PLANNING
www.barraco.net
2271 McGREGOR BLVD., SUITE 100 POST OFFICE DRAWER 2800 FORT MYERS, FLORIDA 33902-2800 PHONE (239) 461-3170 FAX (239) 461-3169
FLORIDA CERTIFICATES OF AUTHORIZATION ENGINEERING 7995 - SURVEYING LB-6940
PREPARED FOR



PROJECT DESCRIPTION

WILDBLUE CDD

LEE COUNTY, FLORIDA

THIS PLAN IS PRELIMINARY AND INTENDED FOR CONCEPTUAL PLANNING PURPOSES ONLY.

SITE LAYOUT AND LAND USE INTENSITIES OR DENSITIES MAY CHANGE SIGNIFICANTLY BASED UPON SURVEY, ENGINEERING, ENVIRONMENTAL AND / OR REGULATORY CONSTRAINTS AND / OR OPPORTUNITIES.

DRAWING NOT VALID WITHOUT SEAL, SIGNATURE AND DATE O COPYRIGHT 2023, BARRACO AND ASSOCIATES, INC REPRODUCTION, CHANGES OR ASSIGNMENTS ARE PROHIBITED

PLOT BY	CHRIS PAULY
PLOT DATE	THU. 3-23-2023 - 3:04 PM
LOCATION	J:\23620\DWG\LBR\
FILE NAME	23620LBR15.DWG

CROSS REFERENCED DRAWINGS

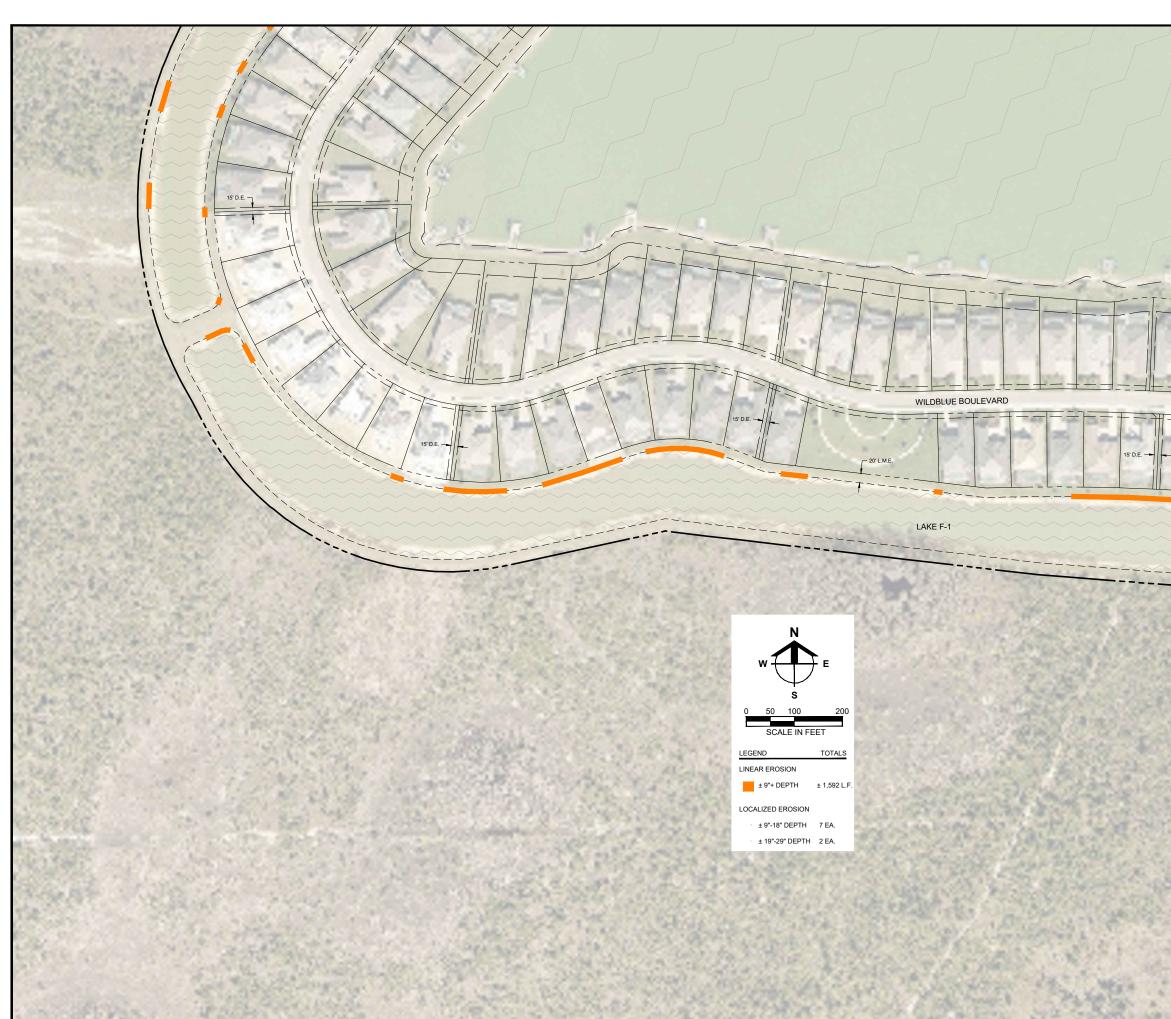
PLAN REVISIONS	
PLAN STATUS	
BID EXHIBIT 03/23/2023	
DETAILED	

LAKE BANK RESTORATION PLAN

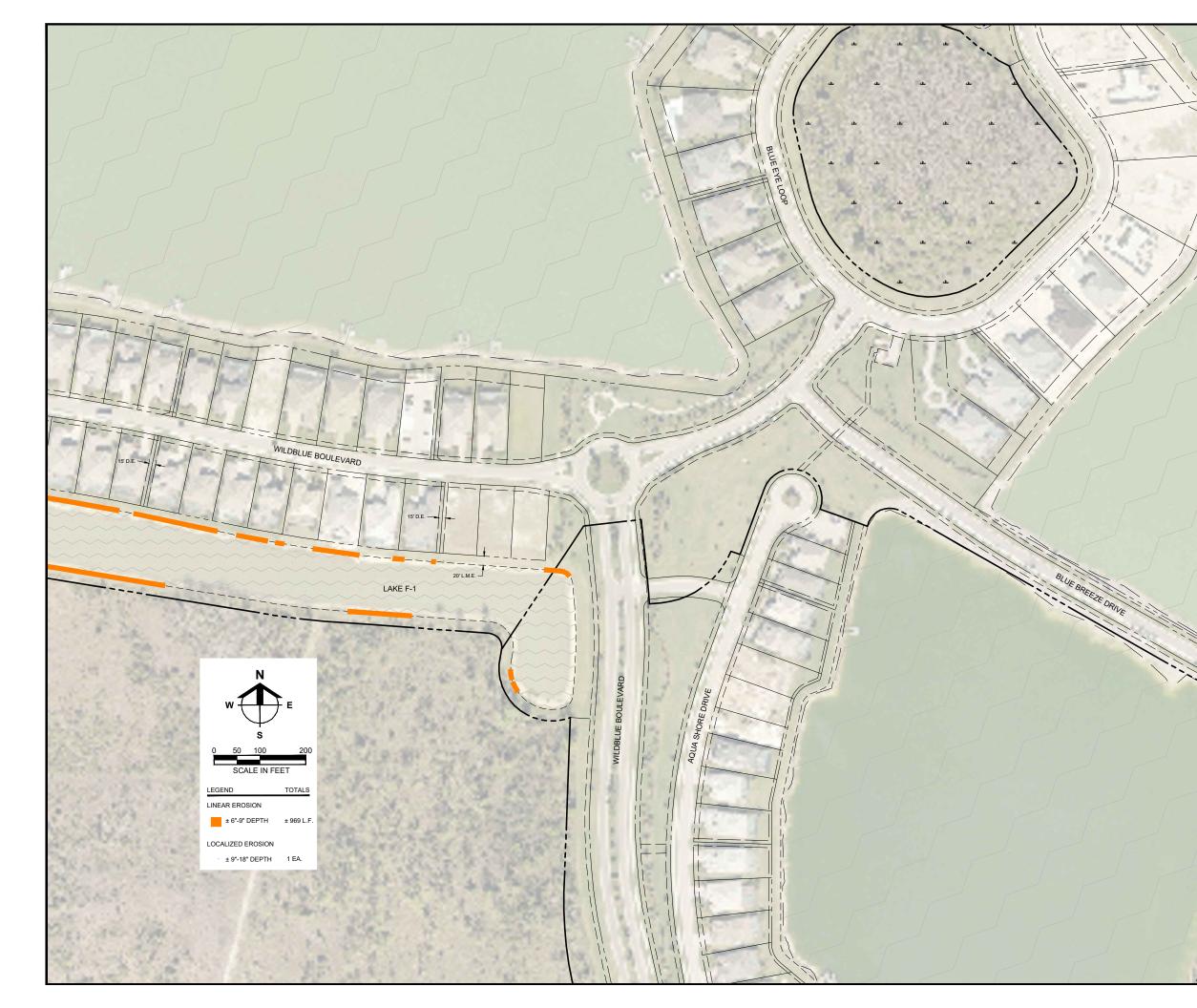
PROJECT / FILE NO.

SHEET NUMBER





	And As CIVIL ENGINEERING LAND PI 2271 McGREGOR POST OFFICE FORT MYERS, FL PHONE (23 FAX (239) FLORIDA CERTIFICATE ENGINEERING 7995	BLVD., SUITE 100 DRAWER 2800 DRIDA 33902-2800 9) 461-3170 461-3169 ES OF AUTHORIZATION	
		BLUE	
	LEE COUNTY, FLORIDA		
	THIS PLAN IS PRELIMINARY AND INTENDED FOR CONCEPTUAL PLANNING PURPOSES ONLY. SITE LAYOUT AND LAND USE INTENSITIES OR DENSITIES MAY CHANGE SIGNIFICANTLY BASED UPON SURVEY, ENGINEERING, ENVIRONMENTAL AND / OR REGULATORY CONSTRAINTS AND / OR OPPORTUNITIES.		
	COPYRIGHT 2023, BARR	T SEAL, SIGNATURE AND DATE ACO AND ASSOCIATES, INC.	
S FAT CARE	REPRODUCTION, CHANGES OR ASSIGNMENTS ARE PROHIBITED FILE NAME 23620LBR15.DWG		
The Open of the lot of the lot of the	LOCATION J:\23620\DWG\LBR\ PLOT DATE THU. 3-23-2023 - 3:05 PM		
	PLOT BY CHRIS PAULY CROSS REFERENCED DRAWINGS		
and the second second			
State of the State of the	PLAN RE	VISIONS	
Charles Sander			
The age have all when a can			
Carl States and States			
and the second second			
and a brand that the			
and the second	PLAN STATUS BID EXHIBIT		
	DETA LAKE	VILED BANK TION PLAN	
Contraction of the second second	PROJECT / FILE NO.		
AND	23620	3.7	



R arraco
and Associates, Inc.
CIVIL ENGINEERING - LAND SURVEYING LAND PLANNING
www.barraco.net
2271 McGREGOR BLVD., SUITE 100 POST OFFICE DRAWER 2800 FORT MYERS, FLORIDA 33902-2800 PHONE (239) 461-3170 FAX (239) 461-3169
FLORIDA CERTIFICATES OF AUTHORIZATION ENGINEERING 7995 - SURVEYING LB-6940
PREPARED FOR



PROJECT DESCRIPTION

WILDBLUE CDD

LEE COUNTY, FLORIDA

THIS PLAN IS PRELIMINARY AND INTENDED FOR CONCEPTUAL PLANNING PURPOSES ONLY.

SITE LAYOUT AND LAND USE INTENSITIES OR DENSITIES MAY CHANGE SIGNIFICANTLY BASED UPON SURVEY, ENGINEERING, ENVIRONMENTAL AND / OR REGULATORY CONSTRAINTS AND / OR OPPORTUNITIES.

DRAWING NOT VALID WITHOUT SEAL, SIGNATURE AND DATE COPYRIGHT 2023, BARRACO AND ASSOCIATES, INC REPRODUCTION, CHANGES OR ASSIGNMENTS ARE PROHIBITED

FILE NAME	23620LBR15.DWG
LOCATION	J:\23620\DWG\LBR\
PLOT DATE	THU. 3-23-2023 - 3:05 PM
PLOT BY	CHRIS PAULY

CROSS REFERENCED DRAWINGS

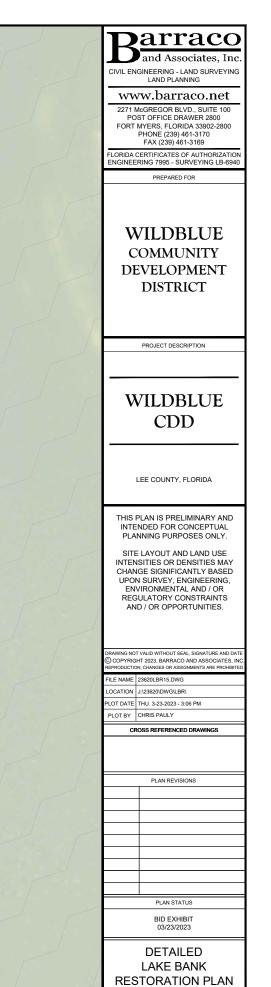
	PLAN REVISIONS
	PLAN STATUS
	BID EXHIBIT
	03/23/2023
	DETAILED
	LAKE BANK
RES	TORATION PLAN

SHEET NUMBER

3.8

PROJECT / FILE NO.

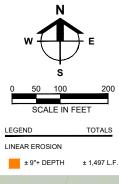


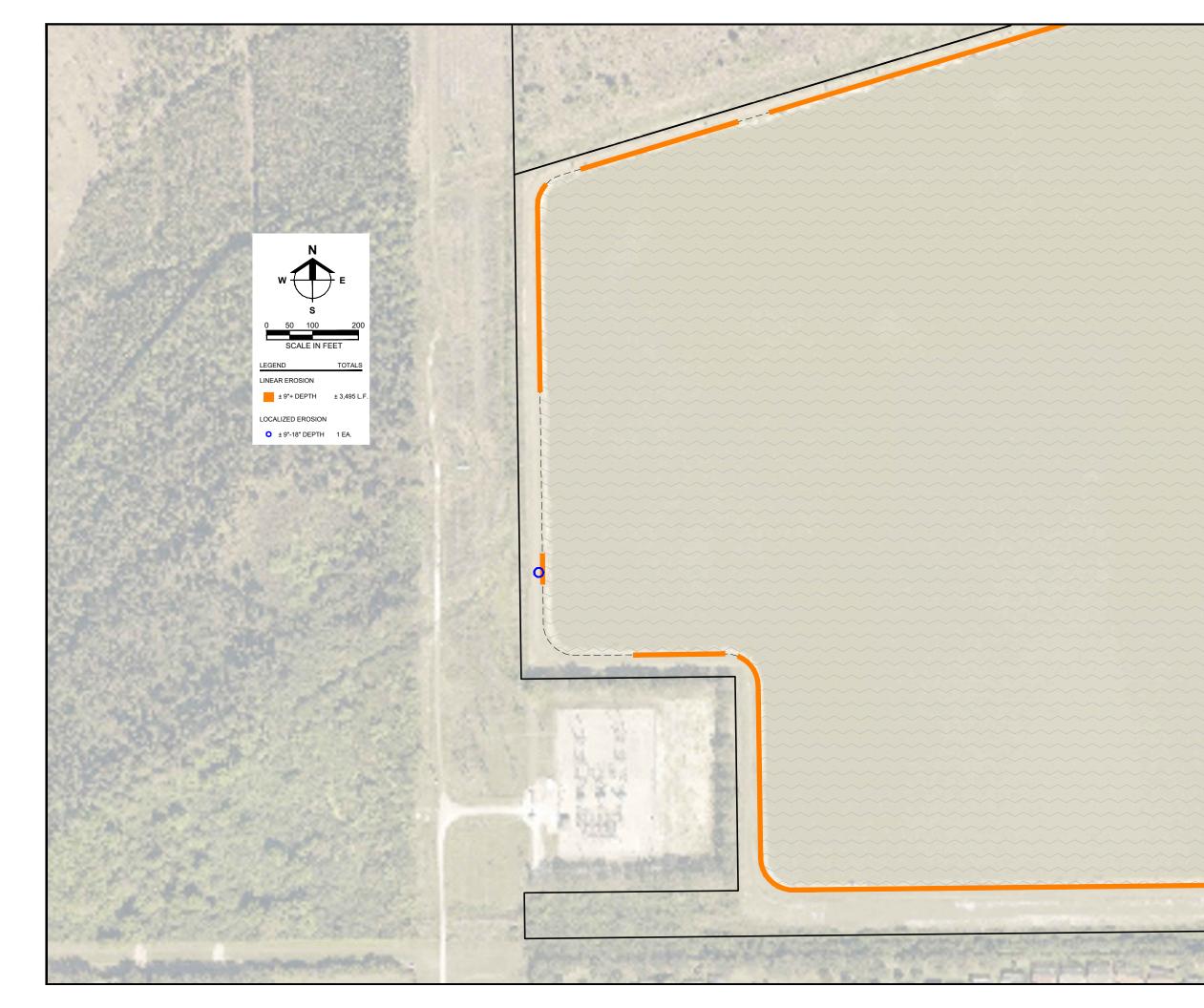


PROJECT / FILE NO.

23620

SHEET NUMBER





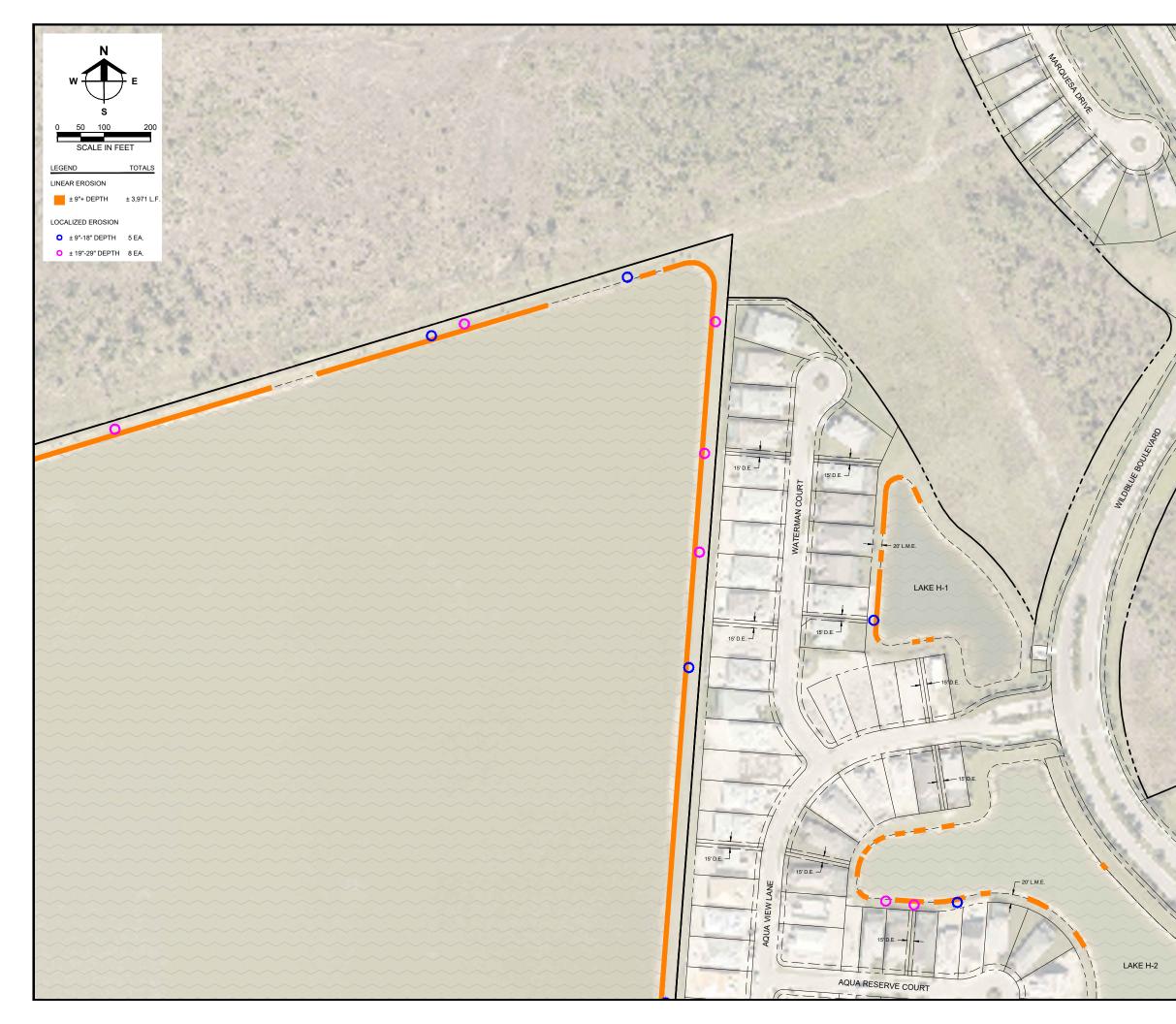
$\sim\sim$		arraco	
\sim		arraco	
\sim	\mathbf{L}	and Associates, Inc.	
\sim	CIVIL EN	IGINEERING - LAND SURVEYING LAND PLANNING	
\sim		ww.barraco.net	
\sim	_	McGREGOR BLVD., SUITE 100	
\sim	PC	OST OFFICE DRAWER 2800	
\sim	FORT	MYERS, FLORIDA 33902-2800 PHONE (239) 461-3170	
\sim		FAX (239) 461-3169	
\sim		CERTIFICATES OF AUTHORIZATION ERING 7995 - SURVEYING LB-6940	
· · ·		PREPARED FOR	
		THEFTHEDTON	
· · · · ·			
	XX	VILDBLUE	
	C	COMMUNITY	
	DI	EVELOPMENT	
		DISTRICT	
		DISTRICT	
\sim			
\sim			
\sim		PROJECT DESCRIPTION	
\sim			
~~~			
$\sim$			
$\sim$	V	VILDBLUE	
$\sim$		CDD	
		CDD	
$\sim$			
$\sim$		LEE COUNTY, FLORIDA	
~~~~~~~~~~~~~~~~~~~~~~~~~~~~~~~~~~~~~~			
\sim	TUIS	PLAN IS PRELIMINARY AND	
	INTE	ENDED FOR CONCEPTUAL	
$\sim \sim$	PLA	NNING PURPOSES ONLY.	
\sim	SITE LAYOUT AND LAND USE		
\sim	INTENSITIES OR DENSITIES MAY CHANGE SIGNIFICANTLY BASED		
\sim	UPON SURVEY, ENGINEERING,		
\sim	ENVIRONMENTAL AND / OR REGULATORY CONSTRAINTS		
\sim	AND / OR OPPORTUNITIES.		
\sim			
	DRAWING NO	T VALID WITHOUT SEAL, SIGNATURE AND DATE	
	C COPYRIG	SHT 2023, BARRACO AND ASSOCIATES, INC.	
		23620LBR15.DWG	
		J:\23620\DWG\LBR\	
	PLOT DATE	THU. 3-23-2023 - 3:06 PM	
	PLOT BY	CHRIS PAULY	
	CF	ROSS REFERENCED DRAWINGS	
		DI AN DEVISIONS	
		PLAN REVISIONS	
		+	
		PLAN STATUS	
		BID EXHIBIT	
		BID EXHIBIT	

RESTORATION PLAN

SHEET NUMBER

3.10

PROJECT / FILE NO.



			raco
			sociates, Inc. - LAND SURVEYING
		LAND PL	ANNING
			BLVD., SUITE 100
	POST FORT MY	OFFICE D	DRAWER 2800 DRIDA 33902-2800
	PHONE (239) 461-3170 FAX (239) 461-3169		
	FLORIDA CERTIFICATES OF AUTHORIZATION ENGINEERING 7995 - SURVEYING LB-6940		
		PREPARI	ED FOR
20'LME.	W	ת וו	
			BLUE unity
			PMENT
		DISTI	
		-	
	P	PROJECT DE	SCRIPTION
LAKE G-2		_	_
	W		BLUE
		CĽ	DD
/	LEE COUNTY, FLORIDA		
	THIS PL		
	THIS PLAN IS PRELIMINARY AND INTENDED FOR CONCEPTUAL PLANNING PURPOSES ONLY.		
1. 1. 1. 1. C. 2.			ND LAND USE DENSITIES MAY
LE DESCRIPTION ALL	CHANGE	E SIGNIFI	CANTLY BASED ENGINEERING,
A CONTRACTOR OF A CONTRACTOR	REGUL	LATORY	TAL AND / OR CONSTRAINTS
	AND /	UR OPP	ORTUNITIES.
The states	C COPYRIGHT 2	2023, BARRA	SEAL, SIGNATURE AND DATE CO AND ASSOCIATES, INC.
and the second	FILE NAME 236		
1 - 1 - 1 - 1	LOCATION J:\23620\DWG\LBR\ PLOT DATE THU. 3-23-2023 - 3:06 PM		
· · · · · · · · · · · · · · · · · · ·	PLOT BY CHRIS PAULY CROSS REFERENCED DRAWINGS		
A STATE STATE	CROS	SREFEREN	CED DRAWINGS
A DEAL			
		PLAN RE\	/ISIONS
1 i i'll			
A The second sec		PLAN S	TATUS
LAKE H-4		BID EX 03/23/	
		DETA	ILED
	L	AKE	BANK
	REST	ORAT	ION PLAN
	PROJECT / FI		SHEET NUMBER
	2362	20	3.11



P arraco
and Associates, Inc.
CIVIL ENGINEERING - LAND SURVEYING LAND PLANNING
www.barraco.net
2271 McGREGOR BLVD., SUITE 100 POST OFFICE DRAWER 2800 FORT MYERS, FLORIDA 33902-2800 PHONE (239) 461-3170 FAX (239) 461-3169
FLORIDA CERTIFICATES OF AUTHORIZATION ENGINEERING 7995 - SURVEYING LB-6940
PREPARED FOR

WILDBLUE
COMMUNITY
DEVELOPMENT
DISTRICT

PROJECT DESCRIPTION

WILDBLUE CDD

LEE COUNTY, FLORIDA

THIS PLAN IS PRELIMINARY AND INTENDED FOR CONCEPTUAL PLANNING PURPOSES ONLY.

SITE LAYOUT AND LAND USE INTENSITIES OR DENSITIES MAY CHANGE SIGNIFICANTLY BASED UPON SURVEY, ENGINEERING, ENVIRONMENTAL AND / OR REGULATORY CONSTRAINTS AND / OR OPPORTUNITIES.

RAWING NOT VALID WITHOUT SEAL, SIGNATURE AND DAT OCOPYRIGHT 2023, BARRACO AND ASSOCIATES, IN PRODUCTION, CHANGES OR ASSIGNMENTS ARE PROHIBITE

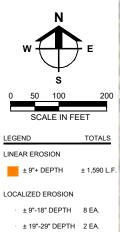
TILE WANE 23020EDITIS.DWO				
LOCATION	J:\23620\DWG\LBR\			
PLOT DATE	THU. 3-23-2023 - 3:07 PM			
PLOT BY	CHRIS PAULY			
CROSS REFERENCED DRAWINGS				
PLAN REVISIONS				

PLAN STATUS
BID EXHIBIT 03/23/2023

DETAILED LAKE BANK **RESTORATION PLAN**

PROJECT / FILE NO. SHEET NUMBER 23620





	Rar	raco	
1 1 1 1 1 1 1 1 1 1 1 1 1 1 1 1 1 1 1		ssociates, Inc.	
LA SALE AND AND AND AND	LAND PI	ANNING	
		BLVD., SUITE 100	
	POST OFFICE FORT MYERS, FL PHONE (23	DRAWER 2800 ORIDA 33902-2800 9) 461-3170) 461-3169	
	FLORIDA CERTIFICATE ENGINEERING 7995	ES OF AUTHORIZATION SURVEYING LB-6940 RED FOR	
	PREPAR	KED FOR	
	1		
	WILD	BLUE	
	16 C	UNITY	
	DEVELO	OPMENT	
	DIST	RICT	
	6		
	2		
	PROJECT D	ESCRIPTION	
NROAD	2		
		BLUE	
ACTIVAL.		DLUL	
1.5		JD	
Y - Contactor	4		
+ Sister	LEE COUNT	TY, FLORIDA	
	36		
2 1 2 2 6			
		INTENDED FOR CONCEPTUAL PLANNING PURPOSES ONLY.	
and the second second	INTENSITIES OF	AND LAND USE R DENSITIES MAY	
	UPON SURVEY	FICANTLY BASED , ENGINEERING, NTAL AND / OR	
	REGULATORY	CONSTRAINTS PORTUNITIES.	
		T SEAL, SIGNATURE AND DATE	
and the second second second	COPYRIGHT 2023, BARR	ACO AND ASSOCIATES, INC. ASSIGNMENTS ARE PROHIBITED	
and the second s	FILE NAME 23620LBR15.0		
	PLOT DATE THU. 3-23-202	3 - 3:07 PM	
1 1 1 1 1 1 1 1 1 1 1 1 1 1 1 1 1 1 1	CROSS REFERE	NCED DRAWINGS	
and the second sec	4		
A state of the state of the	13		
and the state of the	PLAN RE	EVISIONS	
	3		
and the second sec			
	3		
The second second	<u></u>		
	3		
March 1998	Ch.	PLAN STATUS	
A STATE AND A STATE A		XHIBIT 3/2023	
and the second second	DFT		
	LAKE	BANK	
Service and the service of the	RESTORA	TION PLAN	
	PROJECT / FILE NO.	SHEET NUMBER	
A CARLES AND A CAR	23620	3.13	



1. BACKFILL MATERIAL SHALL BE COMPACTED TO A FIRM AND UNYIELDING CONDITION PRIOR TO THE PLACEMENT OF THE PROPOSED COCONUT MAT.

2. ANY LITTORAL PLANTS DISTURBED DURING CONSTRUCTION SHALL BE REPLACED WITH LIKE SPECIES.

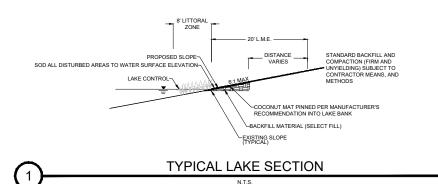
3. ANY AREAS DISTURBED DURING THE CONSTRUCTION ACTIVITIES SHALL BE RE-GRADED AND RE-SODDED WITH THE SAME SPECIES.

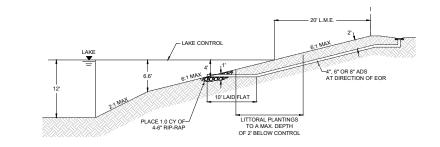
4. CONTRACTOR TO UTILIZE AREAS IDENTIFIED AS "DRAINAGE EASEMENTS" D.E. AND OR LAKE MAINTENANCE EASEMENTS (L.M.E.) IN THIS EXHIBIT FOR ACCESS TO AND FROM LAKE AREAS DURING CONSTRUCTION INCLUDING BUT NOT LIMITED TO LAKE BANKS AND CONSTRUCTION ACCESS AREAS.

5. IT SHALL BE THE CONTRACTOR'S RESPONSIBILITY TO COORDINATE WITH THE OWNER'S REPRESENTATIVE TO PROTECT OR TEMPORARILY REMOVE ANY IRRIGATION WITHIN THE WORK AREAS.

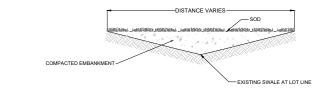
6. ALL EROSION EQUAL TO OR GREATER THAN 9-INCHES VERTICAL OR STEEPER THAN 3.5' HORIZONTAL TO 1' VERTICAL SHALL BE REPAIRED PER THE CROSS SECTIONS PROVIDED.

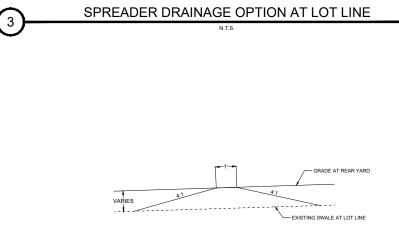
7. CONTRACTOR SHALL IN-HAUL SELECT FILL FOR BACKFILL MATERIAL AS NEEDED TO OBTAIN LINES AND GRADES REQUIRED.



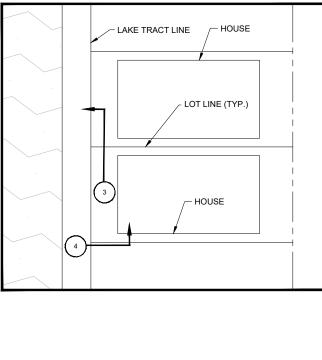








SPREADER DRAINAGE OPTION AT LOT LINE



-			
Dar	raco		
	ssociates, Inc.		
	Sociates, IIIC.		
	LANNING		
www.ba	rraco.net		
	BLVD., SUITE 100		
	DRAWER 2800 ORIDA 33902-2800		
PHONE (23	9) 461-3170) 461-3169		
	S OF AUTHORIZATION		
ENGINEERING 7995	SURVEYING LB-6940		
PREPAR	RED FOR		
WILD	BLUE		
COMM	UNITY		
DEVELO	DEVELOPMENT		
DIST	DISTRICT		
	nie i		
	ESCRIPTION		
PROJECT D	EGORIFTION		
	BLUE		
	DD		
LEE COUNT	LEE COUNTY, FLORIDA		
INTENDED FOR	THIS PLAN IS PRELIMINARY AND INTENDED FOR CONCEPTUAL		
	RPOSES ONLY.		
	AND LAND USE R DENSITIES MAY		
	FICANTLY BASED , ENGINEERING,		
ENVIRONMEN	TAL AND / OR CONSTRAINTS		
AND / OR OP	PORTUNITIES.		
COPYRIGHT 2023, BARR	T SEAL, SIGNATURE AND DATE ACO AND ASSOCIATES, INC. ASSIGNMENTS ARE PROHIBITED		
FILE NAME 23620LBR18.0			
LOCATION J:\23620\DWG			
PLOT DATE THU. 3-23-202			
CROSS REFERE	NCED DRAWINGS		
PLAN RE	EVISIONS		
	STATUS		
	XHIBIT 3/2023		
	ICAL		
	KE		
_	-		
PROJECT / FILE NO.	SHEET NUMBER		
23620	4.0		